

THE PROPOSED UPPER'S QUARRY

Niagara Region Public Meeting October 11, 2023



Introduction

- Debra Walker, MHBC (Planning Consultant)
- Other Team Members present:
 - Kevin Kehl, **Walker** (Manager of Licensing, Approvals and Compliance)
 - Chris Breen, **Walker** (Vice President, Government and Community Relations)



Presentation Overview

Why here?
 Land use compatibility
 Why now?
 Walker's commitment



Why here?

- Must go where aggregate deposits are located
 - Limestone deposits situated in this location (Lockport Formation)
 - Quality and quantity can vary
 - Deposits at this site are considered some of the highest quality stone in the Province

Resource Area - Stone





Why here?

- Close to market
 - Close proximity to 3 city centres
- Close to the Walker Brothers
 Quarry Licence
 - Approximately 2 km north of site
 - Existing quarry will be depleted in next 5-7 years
 - Proposed to utilize same existing haul route (Thorold Townline Road)



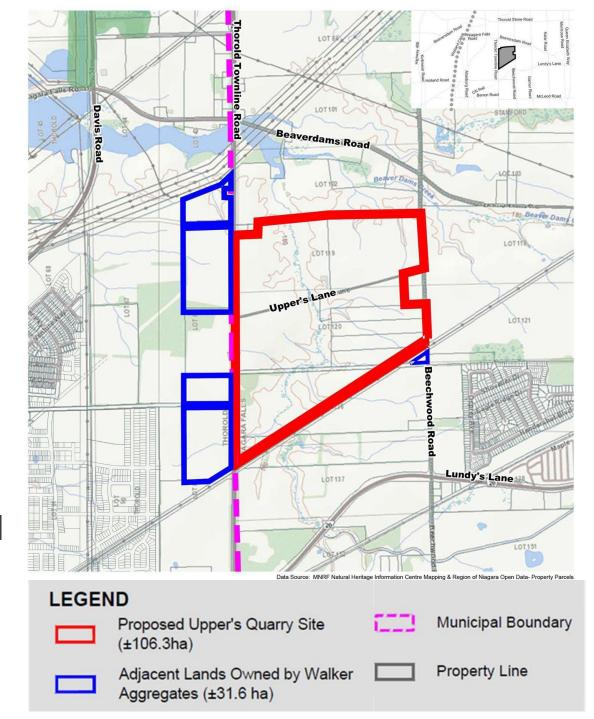
Why here?

- Within identified Aggregate Resource Area but also:
 - ✓ Outside the Niagara Escarpment Plan Area
 - ✓ Outside the Greenbelt Plan Area
 - Outside Specialty Crop (Unique Agricultural Area)
 - ✓ Outside Urban Areas

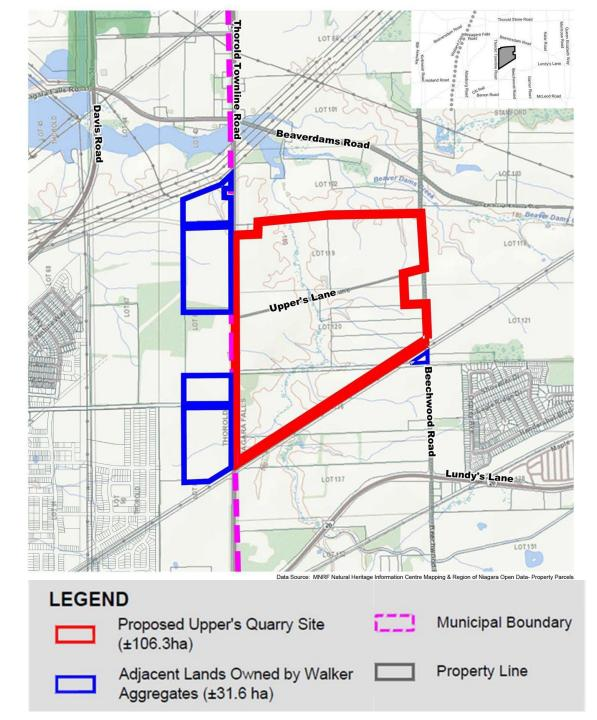


- Aggregate industry is heavily regulated in Ontario
- Provincial criteria and standards

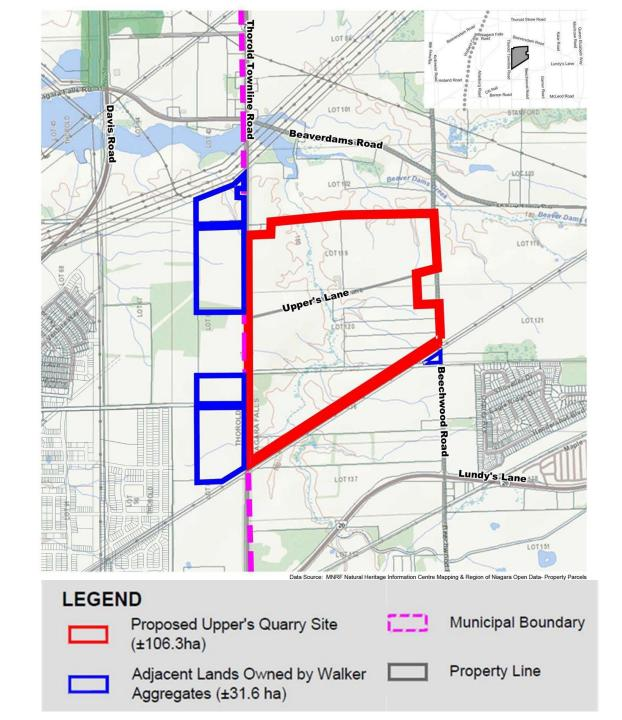
 in place to address land use
 compatibility, human health and
 healthy natural environments
- Studies demonstrate will meet criteria and standards
- Studies prepared by professional experts being peer reviewed by professional experts



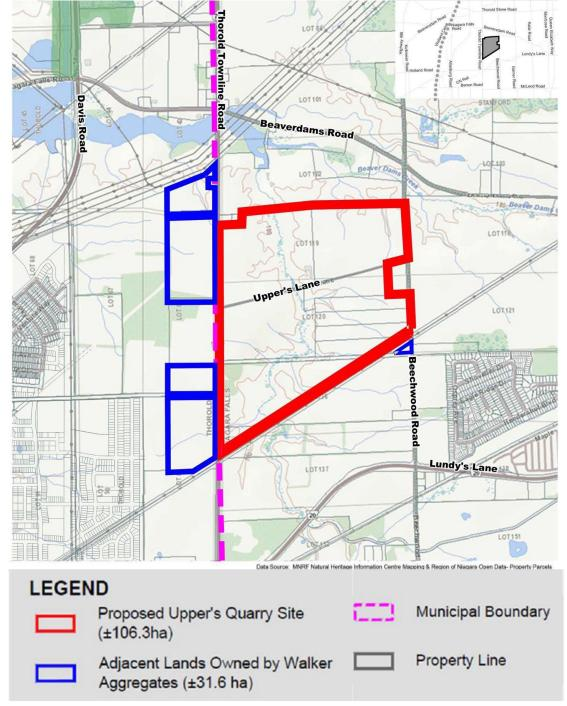
- Studies are not just meeting 'minimum standards'
 - Studies assume 'maximum production levels'
 - Provincial criteria / standards designed to be extremely conservative (i.e. set well above threshold to ensure health and well being protected)



- Extensive monitoring
 - Will be put in place for the life of the quarry
 - Data is regularly checked against criteria/standards by experts
 - Data provided to MNRF as well as the City and Region
 - Walker is held accountable by regulators



- How does all of this get regulated and enforced?
 - Licencee is required to follow detailed ARA Site Plans
 - In Walker's interest to:
 - not exceed Provincial criteria and standards
 - Not receive complaints
 - Operate in compliance
 - If not in compliance, MNRF can revoke licence



Why now?

- Takes years to get enough land consolidated, complete all necessary studies and obtain necessary approvals for a quarry
- Aggregate resources are necessary for Region and City building
 - Niagara forecasted to grow by 214,000 new residents by 2051
 - Walker Brothers Quarry near depletion
 - stone from that quarry primarily serves north-eastern portion of Niagara Region (St. Catherines, Niagara Falls & Thorold)
 - Will provide a continual reserve




Walker - 130 Years in Niagara






Quarry Roadside - Example: Vineland Quarry





Walker's Commitment to You





Thank you





