

New Niagara Official Plan Public Consultation Summary

Planning and Economic Development Committee

January 15, 2020



Project Timeline





Public Consultation Formats

- Public Surveys (Imagine Niagara)
- Special Council Meeting
- Stakeholder Meetings and Local Council Updates
- Direct Public Input (Public Information Centres)
- Planning Advisory Committee





Imagine Niagara (2013/14) and Shape Niagara (2018) - Top Priority Themes











Special Council Meeting – July 2018

Key Themes:

- Agriculture
- Natural environment
- Growth management
- Consultation
- Land use designations





Public Information Centres (PICs)–November 2019

- 4 PICs:
 - Nov. 6 Thorold
 - Nov. 7 Niagara Falls
 - Nov. 13 Grimsby
 - Nov. 14 Fort Erie
- 161 attendees
- 213 interactive board comments
- 61 surveys completed

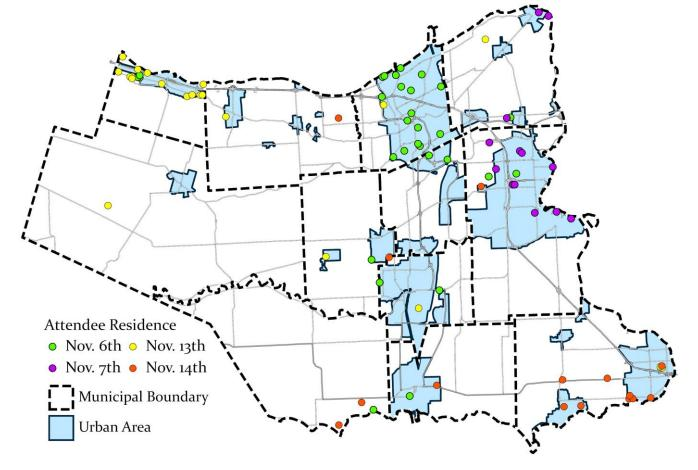




PICs- Map Where You Live

- 79 participants
 - 70% urban area
 - 30% rural area







PICs - Digital Survey

Survey Question		Top 3 Results
What is most important for the future of Niagara?	1. 2. 3.	More transportation options More housing options for all ages and incomes More jobs
What is most important when it comes to managing growth in Niagara?	1. 2. 3.	Directing growth to appropriate locations Using our land and resources wisely Ensuring growth is supported by infrastructure
What do you value the most about Niagara's rural and agricultural areas?	1. 2. 3.	The natural environment, open space and scenery Wineries, events and tourism Access to a variety of local food
What is most important for employment areas?	1. 2. 3.	Access to major infrastructure Locational / financial competitiveness Flexible land use patterns
When planning growth in Niagara, it is important to address climate change.	1. 2. 3.	Strongly agree (32) Agree (11) Strongly disagree (7)

Have your say!






PICs- Interactive Boards

What is most important to you?

Top 5 Results:

- 1. Protecting the natural environment
- 2. Transportation improvements
- 3. More housing options
- 4. Access to open space, waterfronts and natural areas
- 5. Supporting jobs and economic prosperity






PICs-Interactive Boards

What are our biggest challenges and opportunities?

Biggest Challenges	Biggest Opportunities
Low density development	Higher-density development
Housing diversity	More housing options
 Proactive planning 	 More secondary plans
 Archaeological assessment 	 Regional Archaeological
Public transit	Management Plan
 Resource extraction 	 Public transit/complete streets
 Infrastructure for growth 	GO train
 Impacts to natural 	 Manage resource extraction
environment	 Protect natural environment
 Extreme weather events 	 Action on climate change





Next Steps

